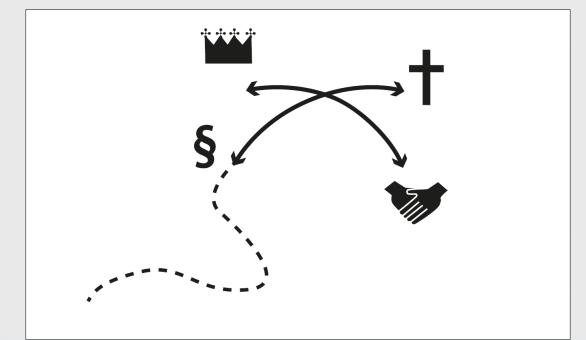
WELCOME TO VIBORG!

Viborg

- Located in the middle of Jutland on a range of steep hills.
- The city dates back to 900 AC.
- Medieval capital of Jutland.
- Religious center("Jerusalem of the North").
- Home for the main court of the western part of Denmark.
- The place where kings were crowned.







Challenges

The accessibility to the cultural heritage is challenged by:

- Steep risings
- A medieval street network
- Stairs
- Cobbled streets







Background

The project about accessibility was realized together with 4 Danish foundations in 2010-2018.

- Realdania
- Bevica Foundation
- The Danish Disability Foundation
- The Labour Market Holiday Fund
- Viborg Municipality

Part of "League of Historical and Accessible Cities" under European Foundation Centre.







ACCESSIBLE ROUTES IN HISTORICAL CITIES

A best practice guide for the planning, design, implementation and marketing of accessible routes in historical urban environments



Focus

- To develop new innovative solutions for both physical measures and communication.
- To make the historical values of Viborg equal accessible to all – without damaging the authenticity.





Focus

- The initiatives benefit and can be used by all – with or without disabilities.
- All have equal access and are free in their choices.







Solutions - physical measures

- New levelled pavements
- Ramps
- Guiding lines and tactile pavement
- Levelled resting platforms
- Using the existing materials of the cityscape – granite.

Tomorrow:


The historical city of Viborg is accessible for all through discreet and almost invisible solutions using the existing materials in the cityscape







Accessibility in a historical city centre – new ways to the cultural heritage in Viborg



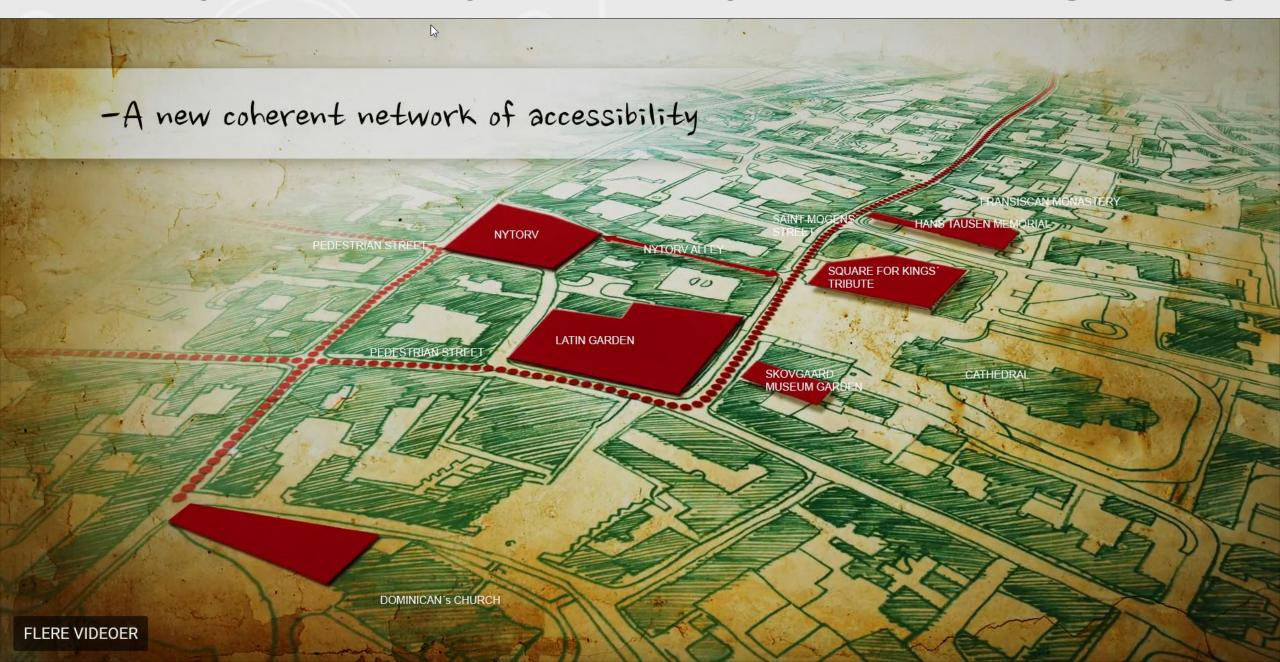
Accessibility in a historical city centre – new ways to the cultural heritage in Viborg











Solutions - communication

- New signs and city models now make it easier to find the way through the city.
- They are made of tombac an existing material in the cityscape.



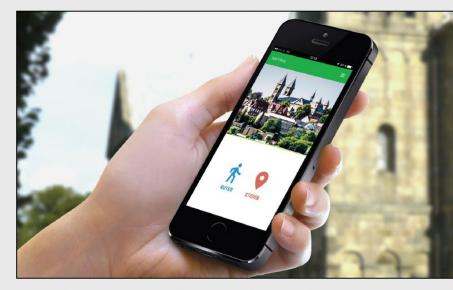


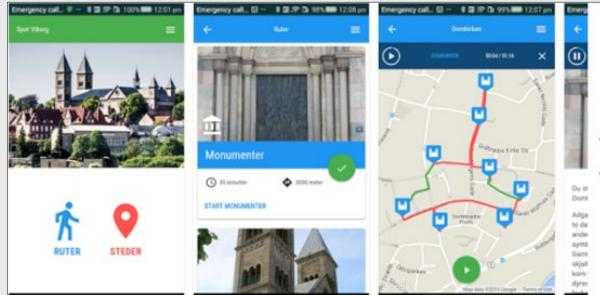


くさ Museumshaven

The app "Spot Viborg"

- Three accessible itineraries: "Monuments", "Churches" or "Secret Places".
- General information about accessible toilets, parking lots etc.
- Using the opportunities given by mobil phones such as GPStracking, sound and vision.





Cooperation

The project is developed and realized in collaboration with a consulting knowledge-panel and a local working group.









"As users we have been an active part of the genesis of this project which gives us a great satisfaction.

We are pleased that accessibility has been seen in a wider perspective than the mere physical aspects.

The process has been positive.
Our proposals have been adopted and further developed thus giving us great value. We are sure that other people will benefit from this also."

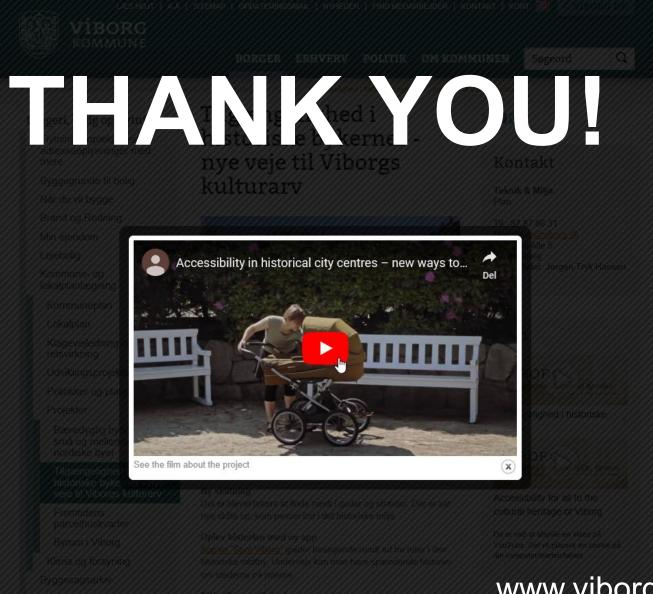


Moving further – a new accessible cultural super-attraction around the cathedral









www.viborg.dk/tilgaengelighed